

THE FUTURE OF PASSENGER RAIL IN OHIO

Parag Agrawal, AICP

Chief Mobility and Infrastructure Officer and Senior Director of Programming

Elliott Lewis, P.E.

Principal Planner



TODAY'S AGENDA

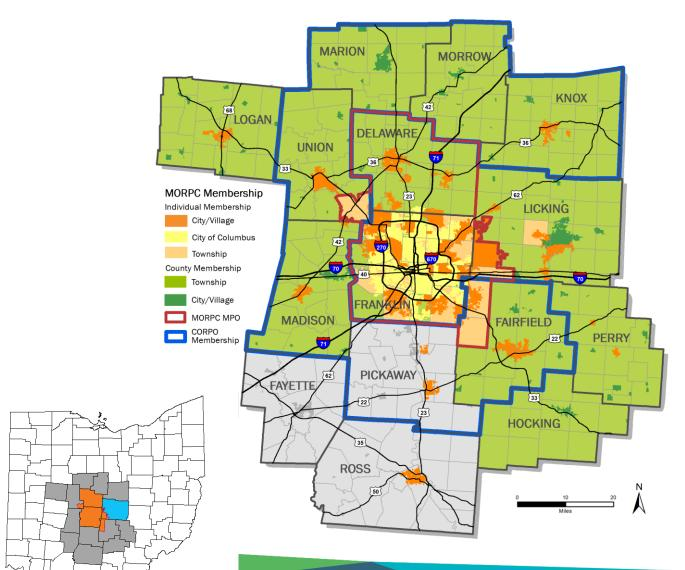
- MORPC and Central Ohio Growth
- Overview of Amtrak in America and Ohio
- Past Planning Efforts
- Current Planning: Corridor ID Program
- Routes in Central Ohio
- Other Passenger Rail Activities
- Integrating Passenger Rail with Community Development





MID-OHIO REGIONAL PLANNING COMMISSION



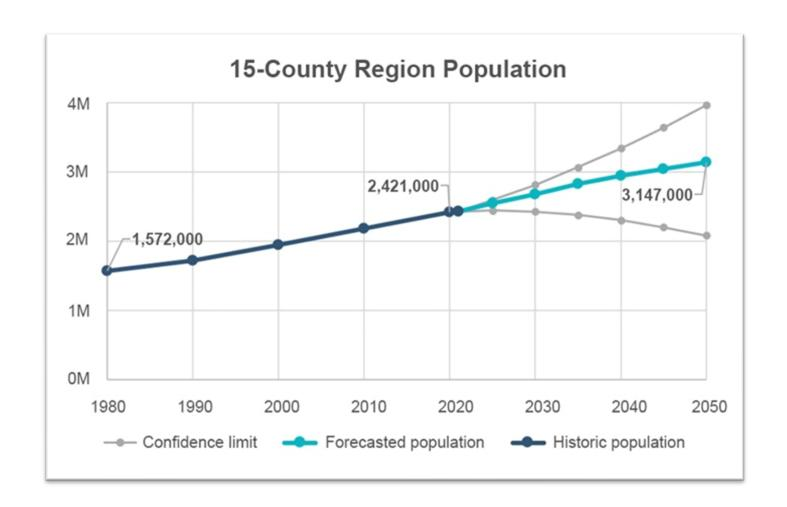


MORPC LCATS

- Regional Council for Columbus, Ohio Region
 2.4 million and growing
- Services for 83 Local Governments
 - Rural * Urban * Suburban
- Focus Areas:
 - Transportation & Infrastructure
 - Development Support (EDD)
 - Planning & Sustainability
 - Data, Research & Mapping
 - Residential Services
 - Policy & Grant Development
 - Engagement
- Key Partner to Businesses & Non-Profits

REGIONAL GROWTH REMAINS STRONG













OVERVIEW - PASSENGER RAIL IN AMERICA





OVERVIEW - PASSENGER RAIL IN OHIO



 Long-distance service only; no statesupported routes

Capitol Limited (Chicago to Washington, DC)

Lake Shore Limited (Chicago to NYC/Boston)

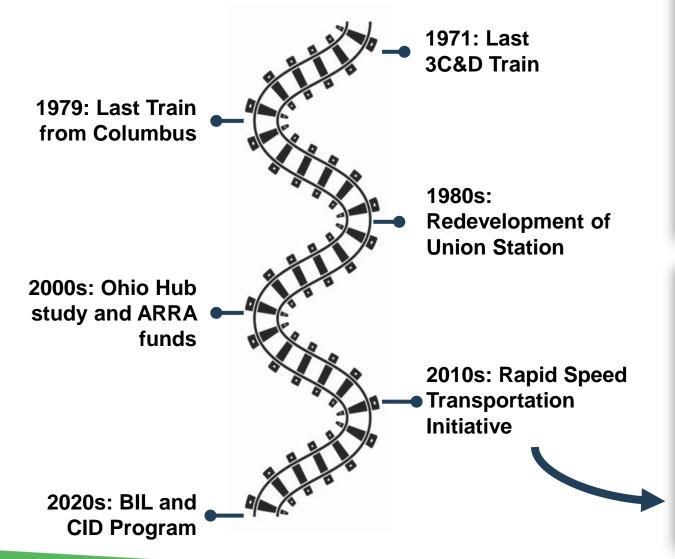
Cardinal (Chicago to NYC via DC)

- One or two trains per day
- No daytime service (after 8:00AM or before 11:00PM)




Amtrak station, Bryan, OH


PAST PLANNING EFFORTS









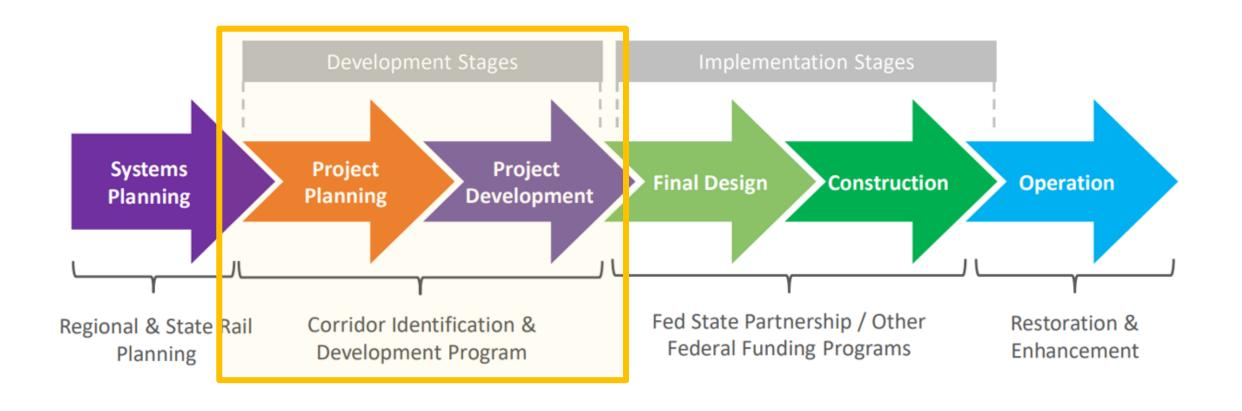






CURRENT PLANNING EFFORTS: FRA ROLES AND PROGRAMS





CORRIDOR ID PROGRAM



Step 1

Selection and Initiation

Step 2

Route Planning

Step 3

Project Development

Capital improvements developed in Step 3 will be placed in a pipeline of projects by the FRA. These will be eligible for future design and construction funding through other federal programs.

CORRIDOR ID PROGRAM – STEP 1



1

Step 1

Selection and Initiation

2

What: Develop scope, schedule, cost estimate for Step 2

Why: Capacity-building to deliver subsequent Steps

Duration: Approx. 6-12 months to complete

Cost/Award: \$500,000 award

3

Local Match: No local match required

CORRIDOR ID PROGRAM – STEP 2



1

Step 2

Route Planning

2

What: Prepare a Service Development Plan (SDP)

Why: Detail route, stations, service, capital improvements

Duration: Approx. 1-3 years to complete

Cost/Award: Determined in Step 1

Local Match: 10% local match

3

CORRIDOR ID PROGRAM – STEP 3



Step 3

Project Development

What: Preliminary engineering, environmental review

Why: Prepare projects for design, construction, service

Duration: Approx. 1-3 years to complete

Cost/Award: Determined in Step 2

Local Match: 20% local match

OHIO CORRIDOR ID PROGRAM AWARDS



CORRIDOR ID PROGRAM UPDATE



- Cincinnati-Dayton-Columbus-Cleveland (3C&D)
 - ORDC is lead sponsor, MORPC as stakeholder
 - Step 1 initiated
 - Packaging early activities with Cleveland-Toledo-Detroit CID corridor
 - Similar timeline as Midwest Connect

Step 1

Step 2

Step 3



CORRIDOR ID PROGRAM UPDATE



- Chicago-Fort Wayne-Columbus-Pittsburgh (Midwest Connect)
 - MORPC is a co-sponsor with Fort Wayne, IN and Southwestern Pennsylvania Commission
 - Kick-off meeting with HNTB in July, working session in October
 - Formalizing roles of corridor supporters, dialogue with other sponsors in Ohio, Indiana, Pennsylvania
 - 6-12 months to complete Step 1 (early 2025)

Step 1 Step 2 Step 3



CENTRAL OHIO PASSENGER RAIL COMMITTEE



Membership

City of Columbus City of Worthington
City of Delaware Delaware County
City of Dublin Logan County
City of Hilliard Granville Township
City of Newark COTA

City of Whitehall CRAA

rthington CRLC
County FCCFA
Inty LCATS
Cownship Columbus Partnership
The Ohio State University

Guests

City of Ft. Wayne ODOT All Aboard Ohio

ORDC

Local source for information and data Communication and messaging Facilitating regional engagement Coalition-building

OTHER MORPC ACTIVITIES



Route planning knowledge exchanges (Brightline Orlando/Miami)

- Amtrak meeting
- Statewide Passenger Rail Coalition (All Aboard Ohio)
- Legislative education and advocacy



FRA Long Distance Service Study

INTEGRATING PASSENGER RAIL WITH COMMUNITY DEVELOPMENT

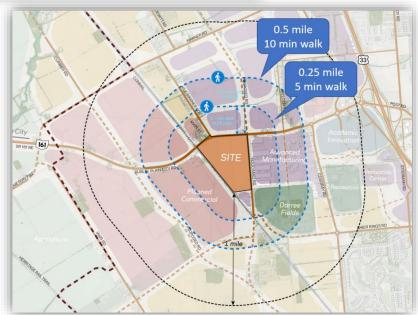




INTEGRATING WITH LOCAL PLANNING

- Several communities integrating potential stations into plan updates
 - Marysville, Dublin, Hilliard, Delaware, others
- Aligning corridor development milestones with local plans
- Service development planning factors for stations





UPTOWN STATION (BLOOMINGTON-NORMAL, IL)





BRUNSWICK STATION (BRUNSWICK, ME)






UNION STATION (RALEIGH, NC)









PARAG AGRAWAL, AICP

Chief Mobility and Infrastructure Office & Senior Director of Programming Mid-Ohio Regional Planning Commission

T: 614.233.4178| **M**: 614.701.6089 pagrawal@morpc.org

ELLIOTT LEWIS, P.E.

Principal Planner
Mid-Ohio Regional Planning Commission

T: 614.233.4185 elewis@morpc.org



